DWH OIL SPILL: COASTAL AREAS

Sean P. Powers University of South Alabama and the Dauphin Island Sea Lab



Perspective

 NCEAS Ecotoxicology working group (Met Dauphin Island Sea Lab - September)

FSU NSF Coastal Rapid Award recipients

NOAA NRDA Trustee Working Groups

 10 yrs in Prince William Sound examining lingering effects (Herring)

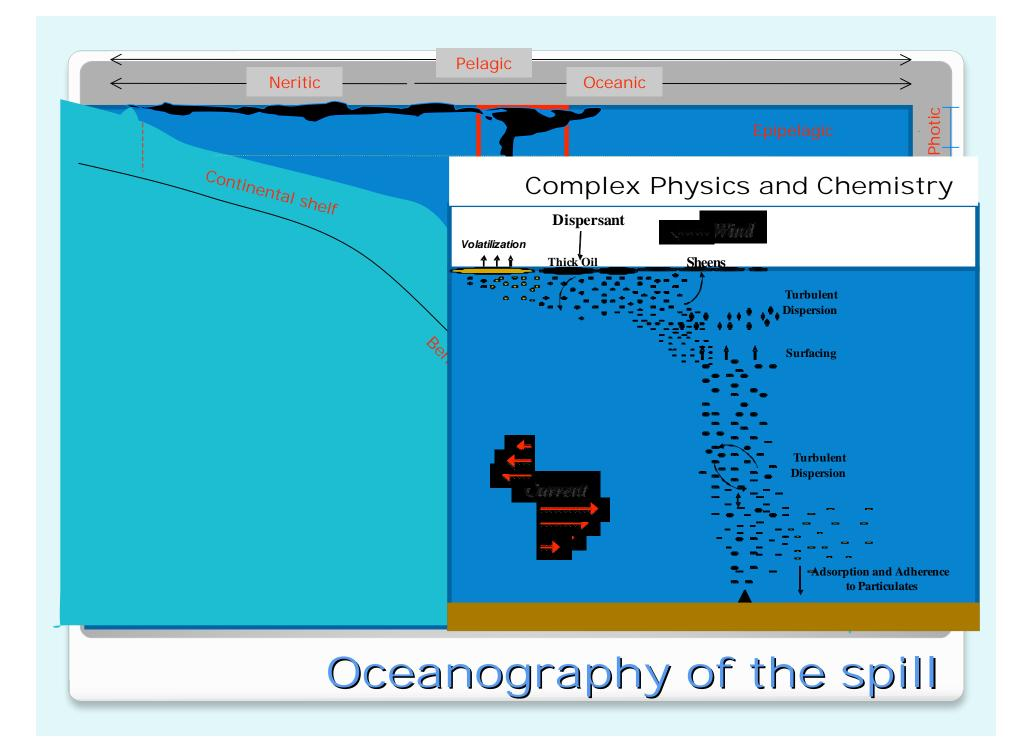






- 60,000 Barrels (2.4 million gallons) of oil and methane discharged per day
- Oil flowed for 86 days following the Deepwater Horizon explosion
- ~200 million gallons of oil discharged.
- Meterological and oceanic conditions initially favored an offshore entrainment.
- After 4 -6 weeks oil began impacting nearshore habitats of Louisiana, Mississippi, Alabama and NW Florida.
- Flow stopped on July 15, 2010

Deepwater Horizon Oil Spill




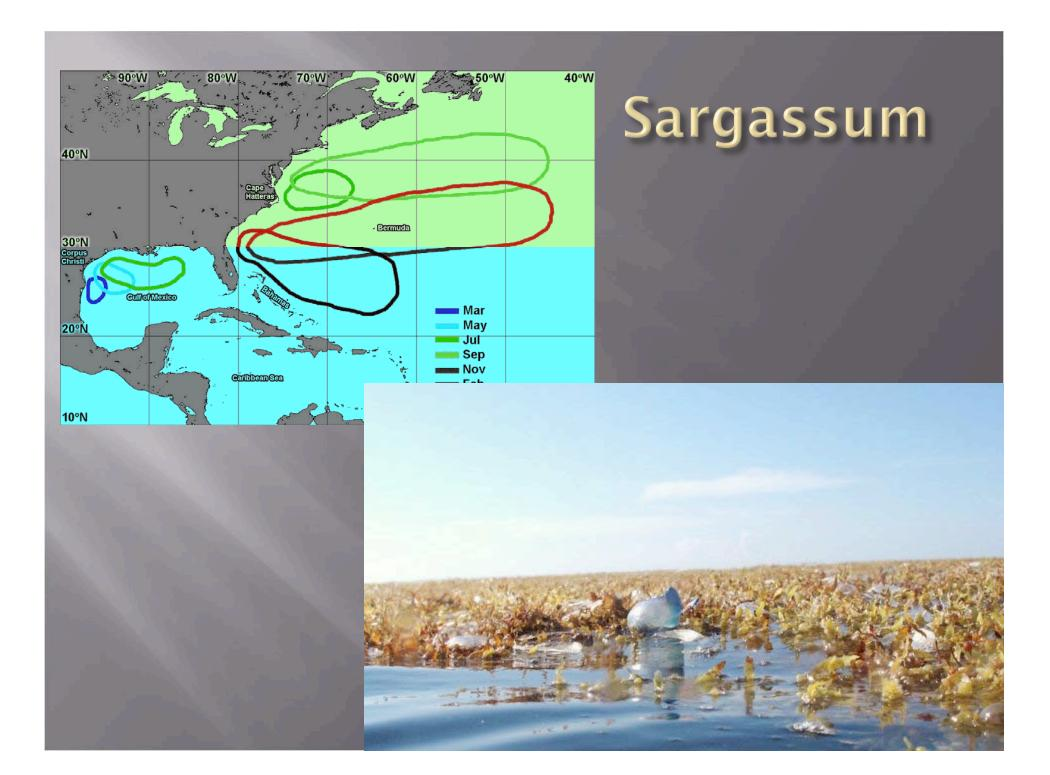
Coastal Nearshore impacts

- Despite herculean efforts (dispersants, burning, booming, etc.) to keep oil offshore-oil entered nearshore/estuarine environments
- Mitigate nearshore impacts vs. scientific uncertainty offshore (Policy & Science Question)
- Observations suggest oil has remained



Estuarine & Marine Habitats











- 11 million gallons of North Slope crude released in short period.
- Fisheries closed for several years in PWS, Herring has still not recovered after 20 yrs.
- 30 resources (habitat or species) seriously injured Four remain injured/unknown recovery.
- Extensive socio-economic and ecological injury.
- Habitat injury responsible for many direct, indirect and lingering effects.
- Response activities resulted in significant damage

Socio-ecological damages are linked and still linger.
Some Lessons from Exxon Valdez

Oil in benthos





Potential mechanisms for habitat degradation

- Contaminant ImpactsOiling
- Response Associated Impacts
 - Dispersants
 - Freshwater diversions/atleration
 - Boom deployments
 - Physical disturbance from clean-up
 - Debris removal
 - Deep beach excavation/cleaning
 - Traffic
 - Human Activity



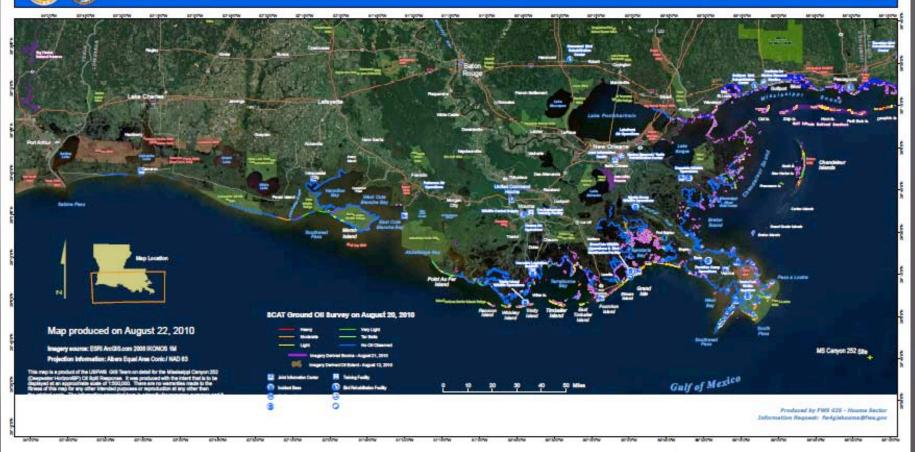
Deepwater Horizon/BP - Daily Oil Impact Assessment DAY 89

HOUMA Sector



Deepwater Horizon/BP - Daily Oil Impact Assessment DAY 124

HOUMA SECTOR



6

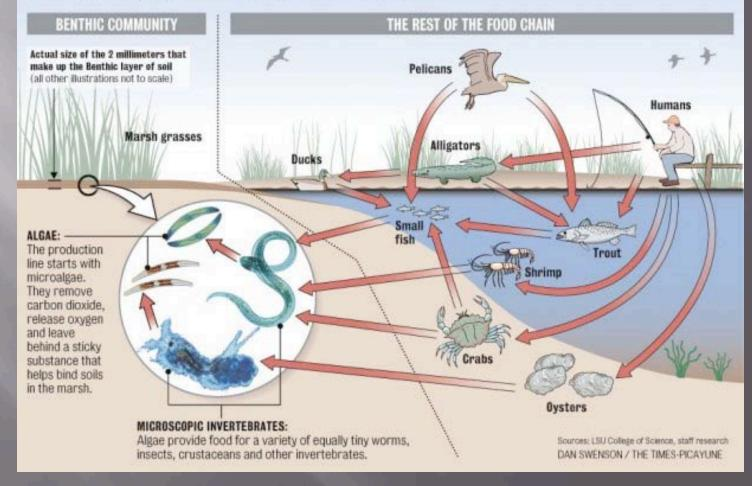
Deepwater Horizon/BP - 5 Day Oil Impact Assessment DAY 140 Houma Sector



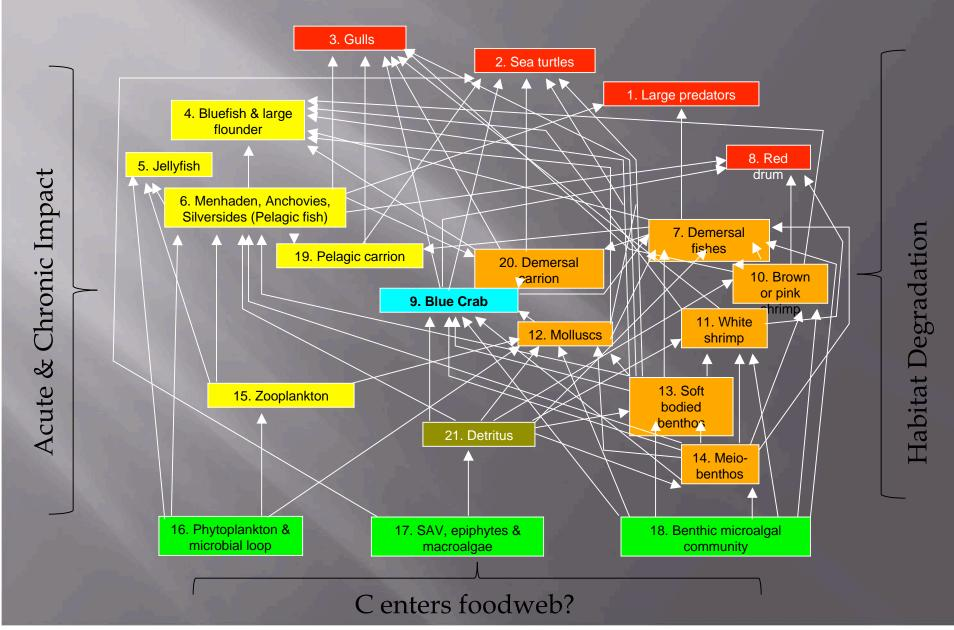
Linking Habitat with Fisheries Production

THE BENTHIC COMMUNITY'S IMPORTANCE TO COASTAL ESTUARIES

The **top 2 millimeters of marsh mud** is host to a teeming community of micro-organisms that make up the food base that drives the entire coastal estuary. While many are concerned with oil-covered birds, scientists are just as concerned about the less photogenic algae and invertebrates living in that top layer that account for half of all life within Louisiana's coastal marshes. If the oil spill seeps its way into the estuaries and smothers the micro-organisms and nutrients, all other animals and plants, assuming they escape the oil themselves, could starve and die.



Model Outline



Some Myths (FSU Workshop)

Myth 1: Now that the well is capped, we no longer need to be worried about oil on our Gulf shores.

The reality is that much oil persists in the environment close to sensitive habitats, and this oil could be the source of long-term, persistent, lowlevel exposures to coastal life. We have learned from previous oil spills, such as the Exxon Valdez and Ixtoc I near Mexico, that toxic oil can persist in the environment for decades.

Some Myths

Myth 2: Dead animals reflect the most significant negative impacts from oil contamination.

Most people are deeply disturbed by images of oiled birds, turtles, and dolphins that are struggling to survive the immediate crisis of oil exposure. These effects are highly visible, are clearly appalling, and demand our attention and action. However, the non-lethal effects on wildlife are significant sources of injury and can affect the long-term integrity of populations.

Some Myths

- Myth 3: Since scientists have learned much from studying other oil spills, nothing new is to be learned from studying the BP spill.
- The Gulf of Mexico harbors many sensitive and complex ecosystems that will respond in unique ways to oil, including seagrass beds, mangrove forests, sub-tropical coral reefs, and salt marshes. All oil spills share some common risks and effects. However, since the chemical nature of crude oils vary extensively and since each ecosystem is different, major oil spills require uniquely tailored and focused research programs to document and learn about their effects.

Some Myths

The massive response activities may result in large areas receiving relatively low concentration of contaminants (although some areas did receive heavy oiling). A key question is what is the effect, if any, of low concentrations of contaminants.

Some myths

- Myth 4: Oil cleanup activities can only help the environment
- Well-recognized is that some well-intentioned interventions can have serious unintended consequences, and these should be considered together with the risks of oiling.



Coastal Questions



- What oil and dispersant contamination has been observed in different coastal regions?
- How can we more effectively monitor and detect contamination in different environments? Alternatively, what methods and techniques are appropriate for monitoring and detection in different coastal environments?
- What impacts on ecosystems and ecosystem services have been observed or can be expected given levels of contamination? What types of studies are needed to better characterize these impacts?



Coastal Questions



- What is the effectiveness of different mitigation strategies? What are potential negative impacts of response and mitigation strategies?
- How can coastal monitoring efforts among federal and non-federal programs be better coordinated and information sharing be promoted?
- What are the methodologies being used by the different NRDA Technical Working Groups and what are the opportunities for other scientists to be involved in NRDA efforts?

Sargassum

Pathway and risk of exposure high
Complex habitat – fills a unique role offshore in "coastal" systems

